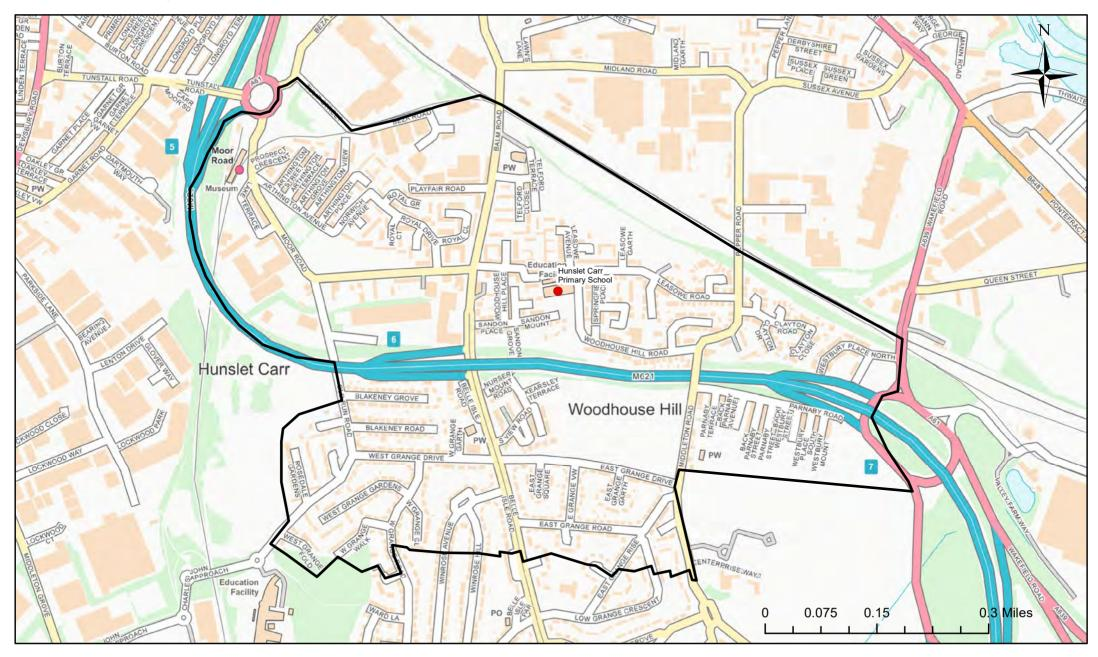
# **Hunslet Carr Primary School Catchment Area**



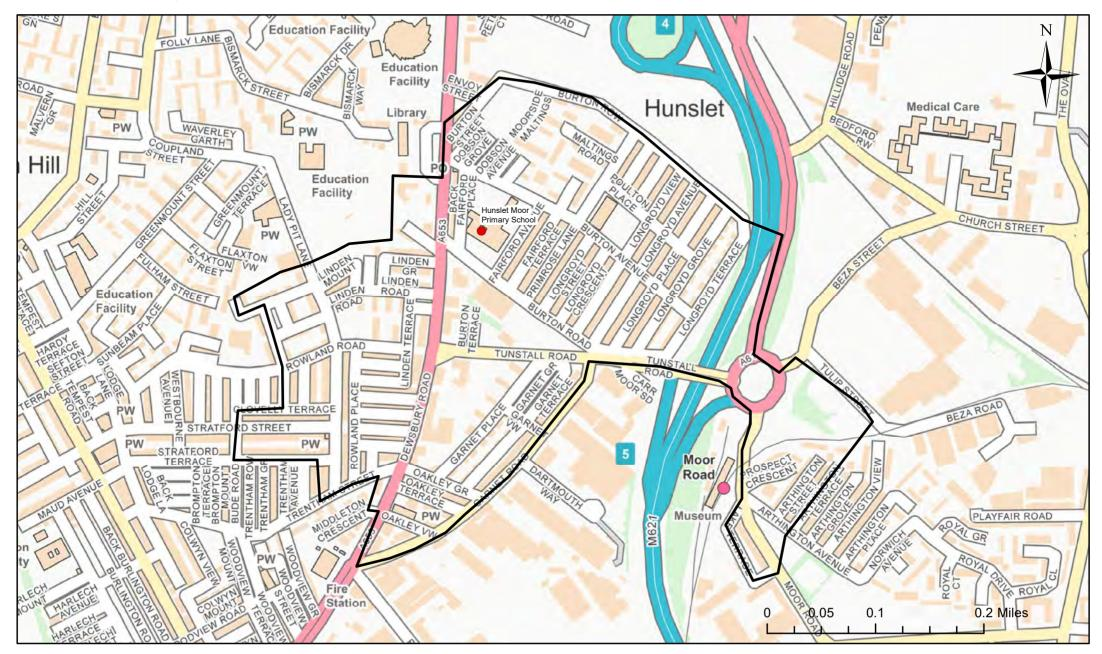


© Crown Copyright. Leeds City Council - 100019567 (2022)
This map produced by the Children's Performance Service, Children's Services, Leeds City Council.

Applicants living in the catchment priority area are not guaranteed a place, but their application would meet the catchment priority of the school's admission policy.



#### **Hunslet Moor Primary School Catchment Area**



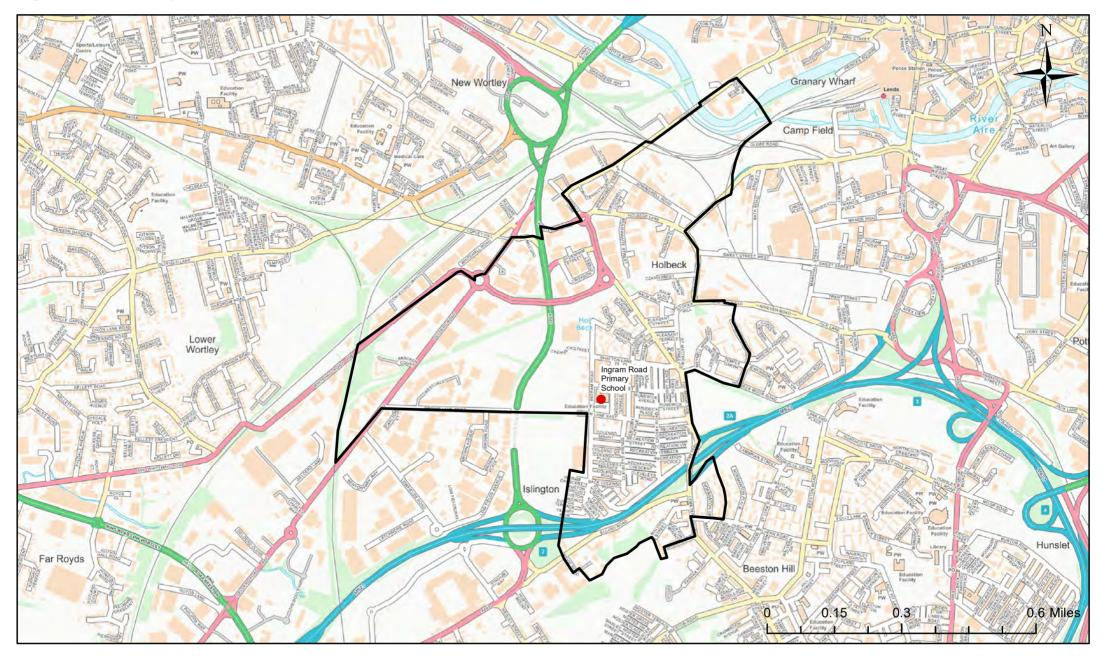


© Crown Copyright. Leeds City Council - 100019567 (2022)
This map produced by the Children's Performance Service, Children's Services, Leeds City Council.

Applicants living in the catchment priority area are not guaranteed a place, but their application would meet the catchment priority of the school's admission policy.



# **Ingram Road Primary School Catchment Area**



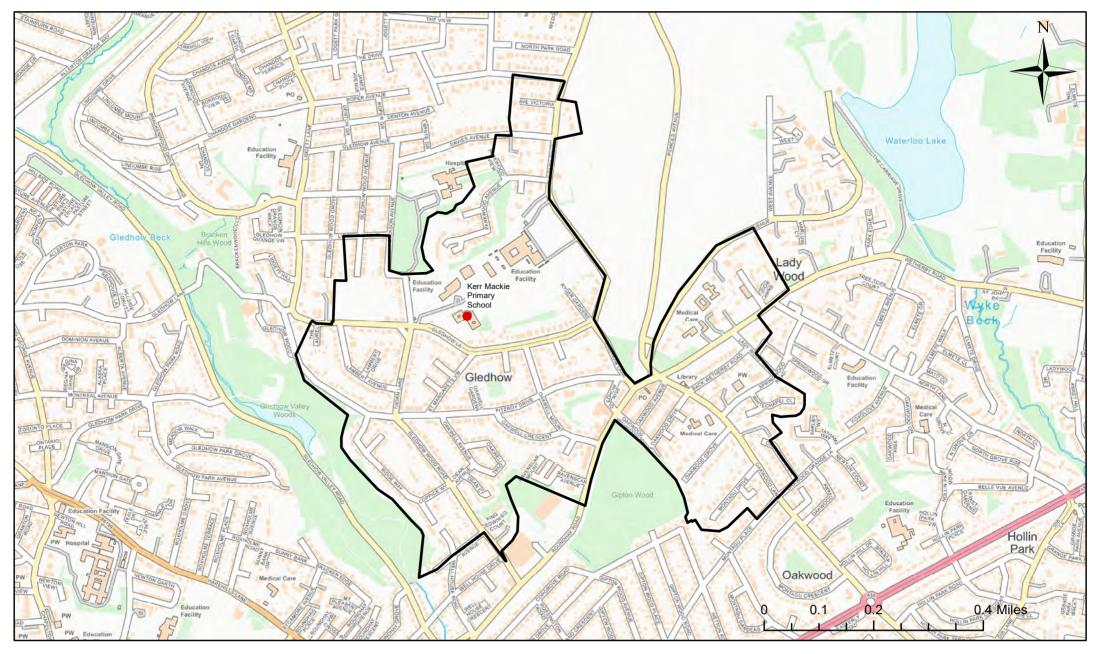


© Crown Copyright. Leeds City Council - 100019567 (2022)
This map produced by the Children's Performance Service, Children's Services, Leeds City Council.

Applicants living in the catchment priority area are not guaranteed a place, but their application would meet the catchment priority of the school's admission policy.



# **Kerr Mackie Primary School Catchment Area**



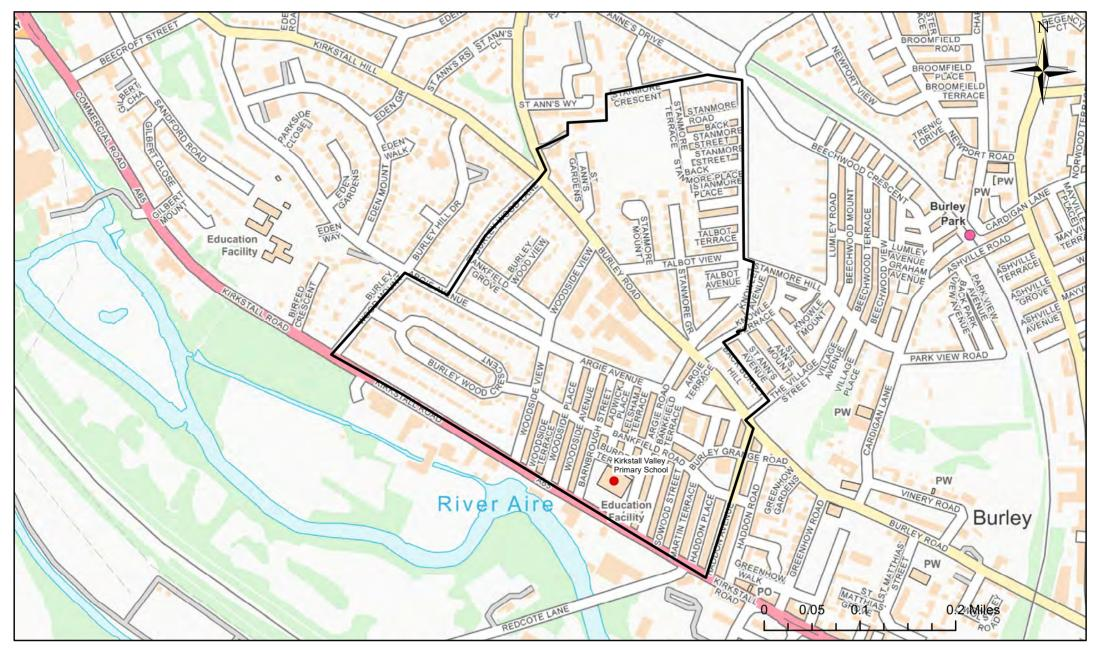


© Crown Copyright. Leeds City Council - 100019567 (2022)
This map produced by the Children's Performance Service, Children's Services, Leeds City Council.

Applicants living in the catchment priority area are not guaranteed a place, but their application would meet the catchment priority of the school's admission policy.



#### Kirkstall Valley Primary School Catchment Area



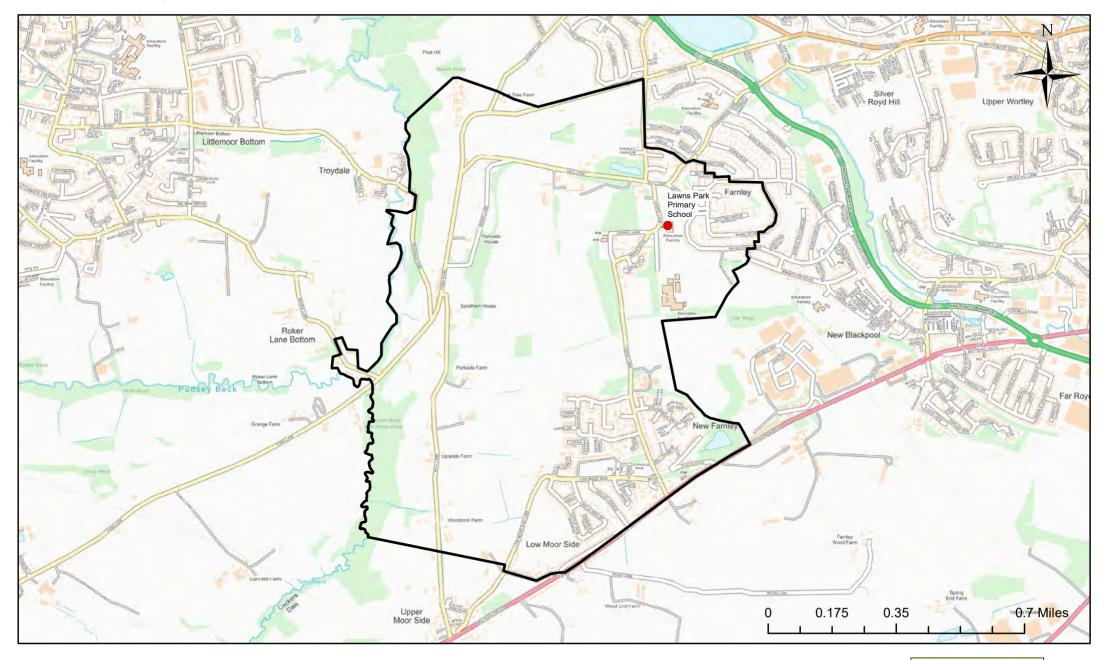


© Crown Copyright. Leeds City Council - 100019567 (2022)
This map produced by the Children's Performance Service, Children's Services, Leeds City Council.

Applicants living in the catchment priority area are not guaranteed a place, but their application would meet the catchment priority of the school's admission policy.



# **Lawns Park Primary School Catchment Area**



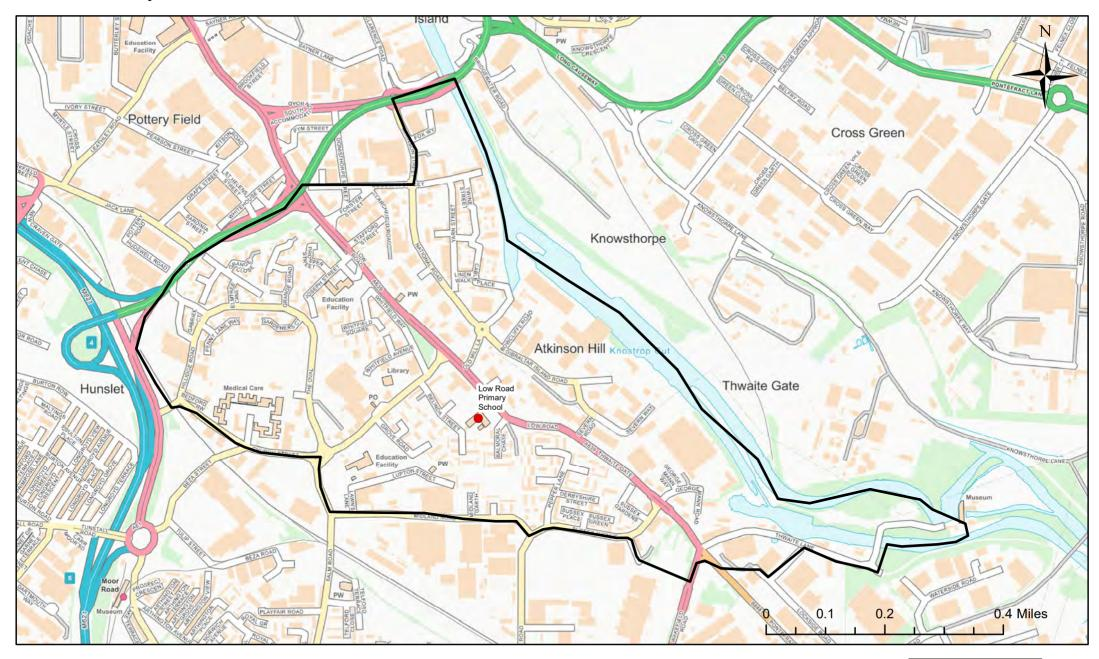


© Crown Copyright. Leeds City Council - 100019567 (2022)
This map produced by the Children's Performance Service, Children's Services, Leeds City Council.

Applicants living in the catchment priority area are not guaranteed a place, but their application would meet the catchment priority of the school's admission policy.



#### **Low Road Primary School Catchment Area**



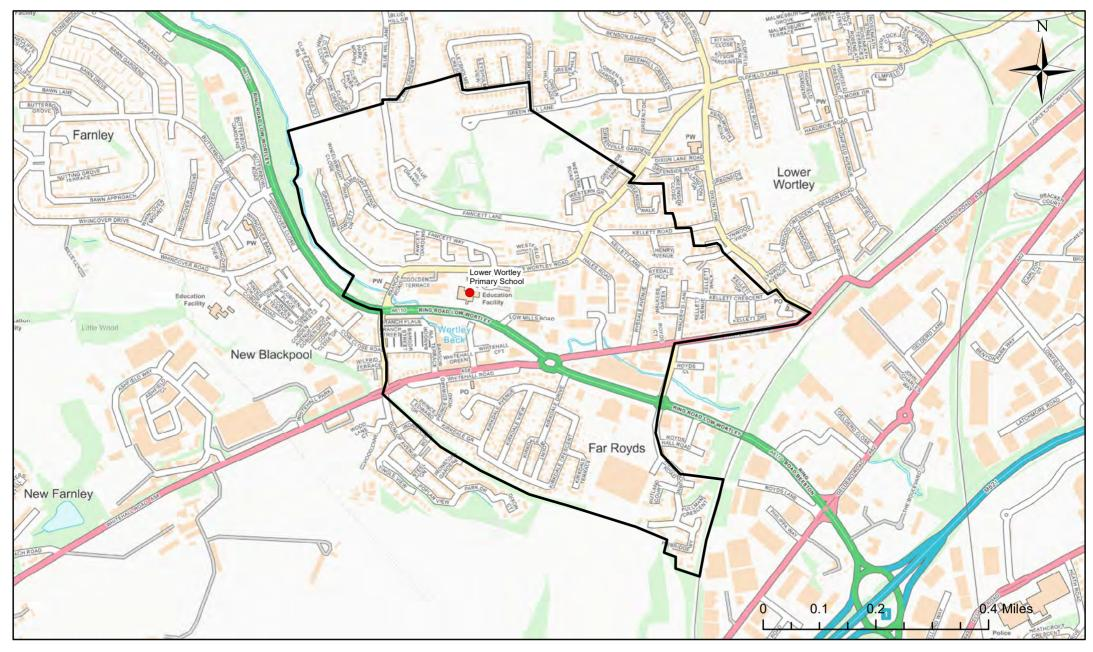


© Crown Copyright. Leeds City Council - 100019567 (2022)
This map produced by the Children's Performance Service, Children's Services, Leeds City Council.

Applicants living in the catchment priority area are not guaranteed a place, but their application would meet the catchment priority of the school's admission policy.



# **Lower Wortley Primary School Catchment Area**



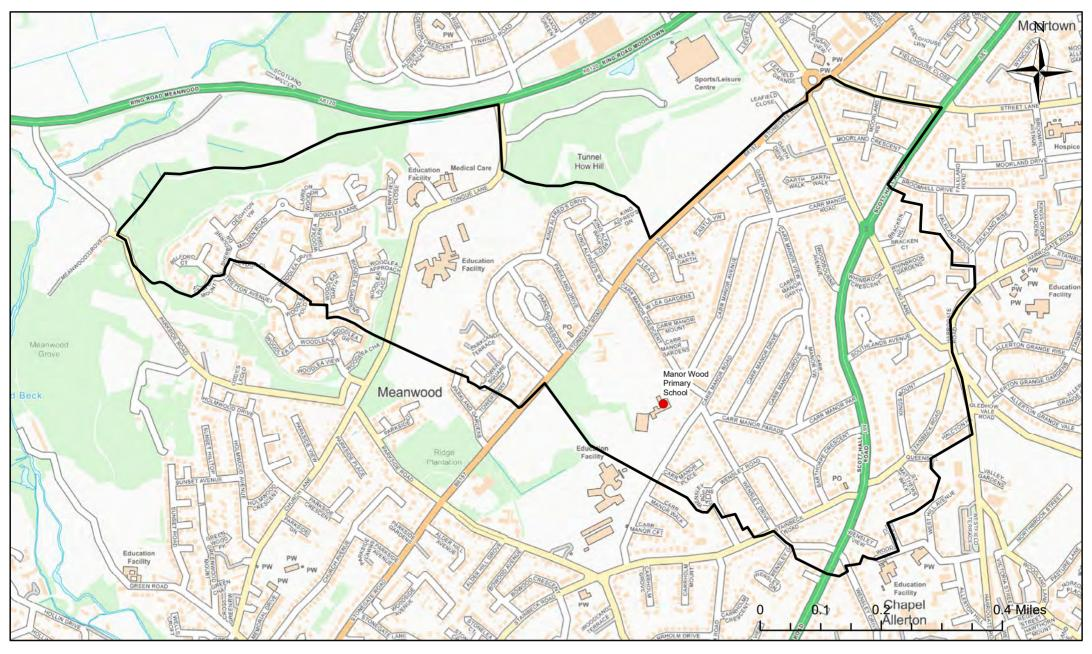


© Crown Copyright. Leeds City Council - 100019567 (2022)
This map produced by the Children's Performance Service, Children's Services, Leeds City Council.

Applicants living in the catchment priority area are not guaranteed a place, but their application would meet the catchment priority of the school's admission policy.



# **Manor Wood Primary School Catchment Area**



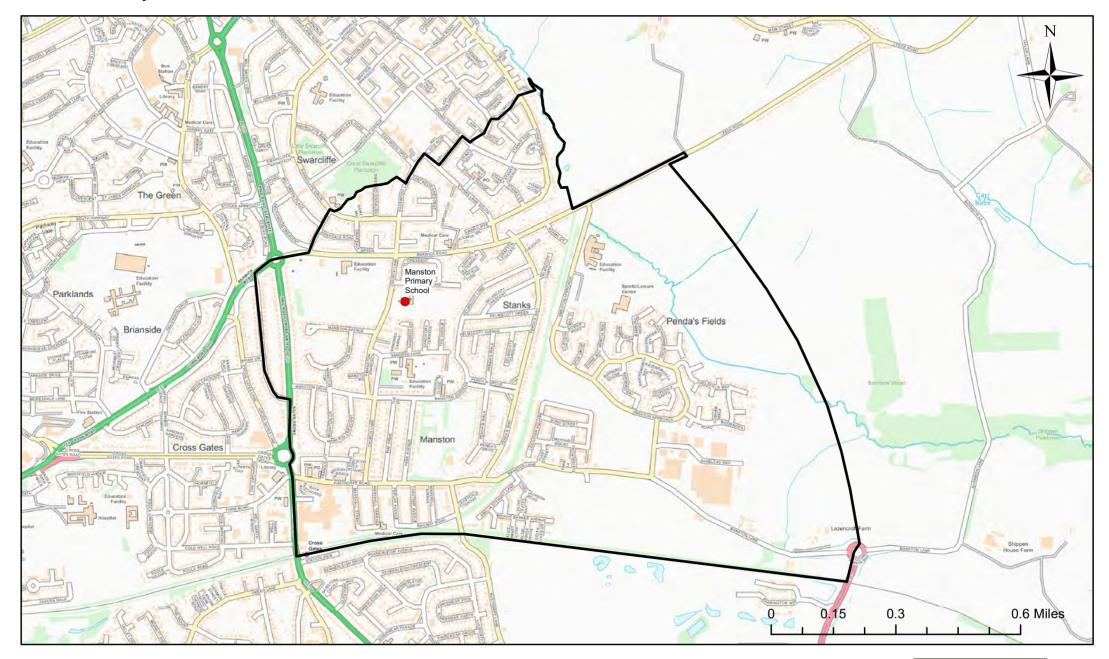


© Crown Copyright. Leeds City Council - 100019567 (2022)
This map produced by the Children's Performance Service, Children's Services, Leeds City Council.

Applicants living in the catchment priority area are not guaranteed a place, but their application would meet the catchment priority of the school's admission policy.



# **Manston Primary School Catchment Area**



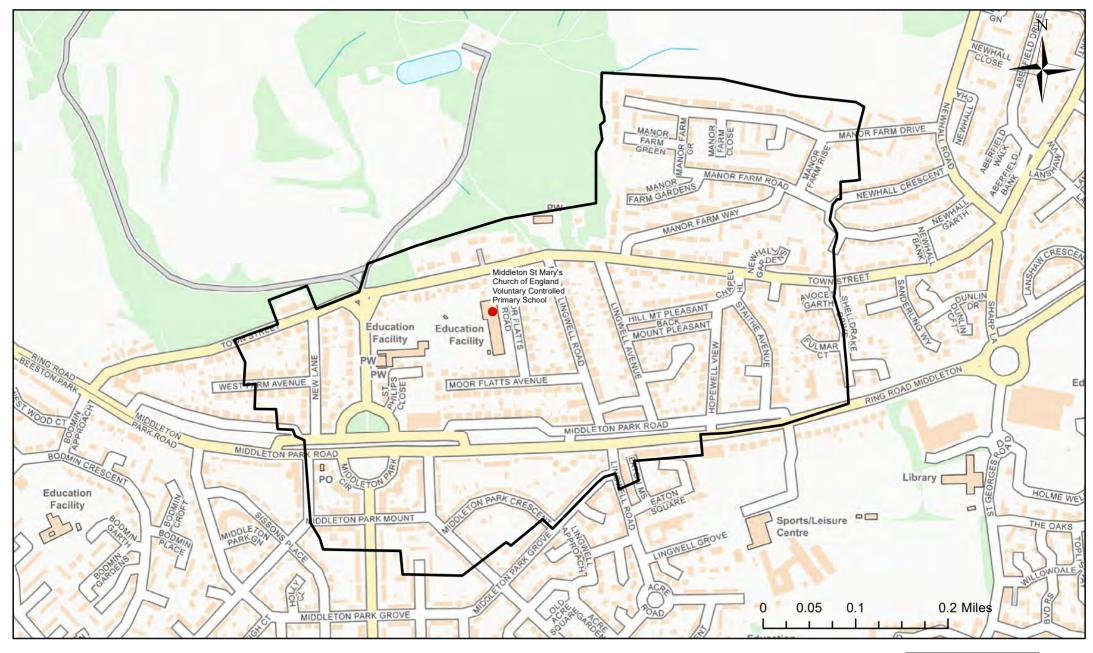


© Crown Copyright. Leeds City Council - 100019567 (2022)
This map produced by the Children's Performance Service, Children's Services, Leeds City Council.

Applicants living in the catchment priority area are not guaranteed a place, but their application would meet the catchment priority of the school's admission policy.



#### Middleton St Mary's Church of England Voluntary Controlled Primary School Catchment Area



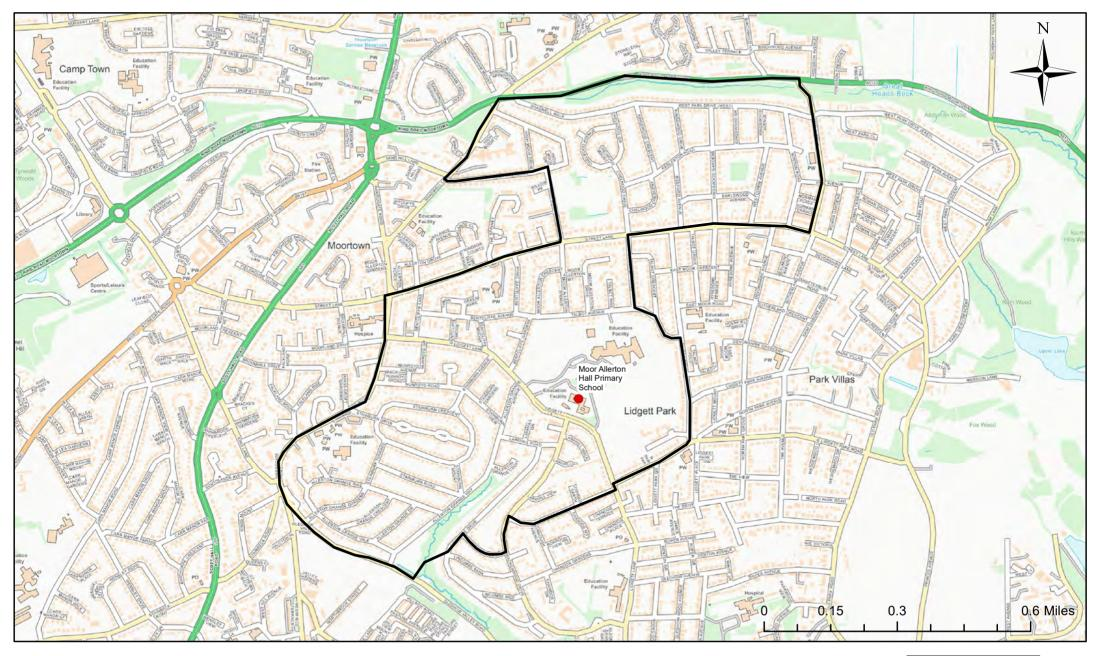


© Crown Copyright. Leeds City Council - 100019567 (2022)
This map produced by the Children's Performance Service, Children's Services, Leeds City Council.

Applicants living in the catchment priority area are not guaranteed a place, but their application would meet the catchment priority of the school's admission policy.



# **Moor Allerton Hall Primary School Catchment Area**



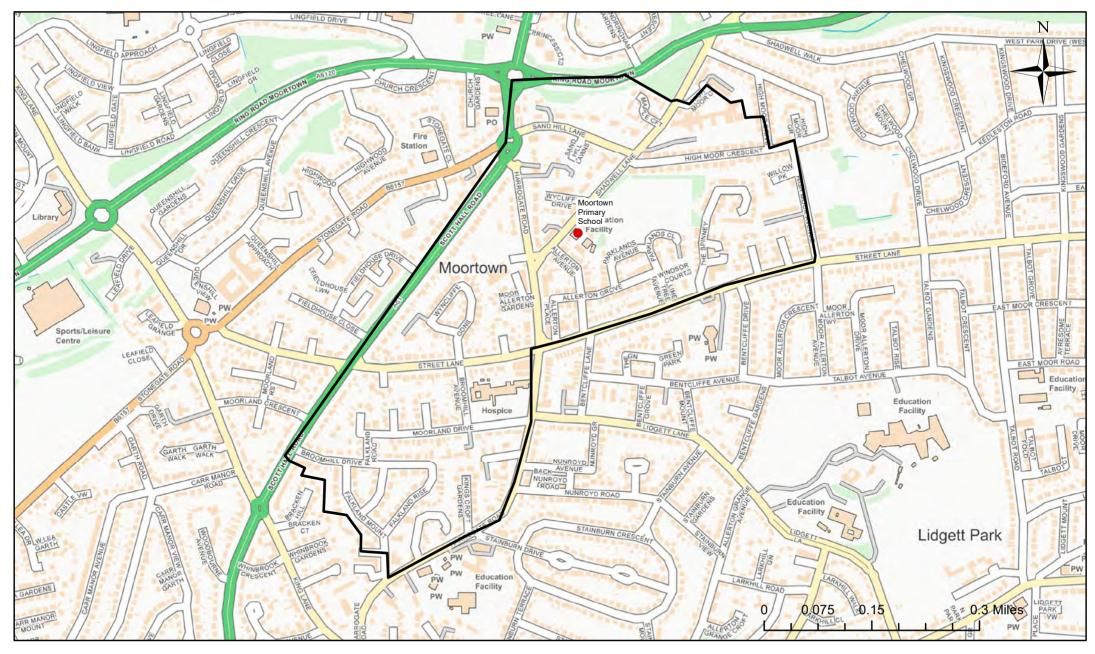


© Crown Copyright. Leeds City Council - 100019567 (2022)
This map produced by the Children's Performance Service, Children's Services, Leeds City Council.

Applicants living in the catchment priority area are not guaranteed a place, but their application would meet the catchment priority of the school's admission policy.



#### **Moortown Primary School Catchment Area**



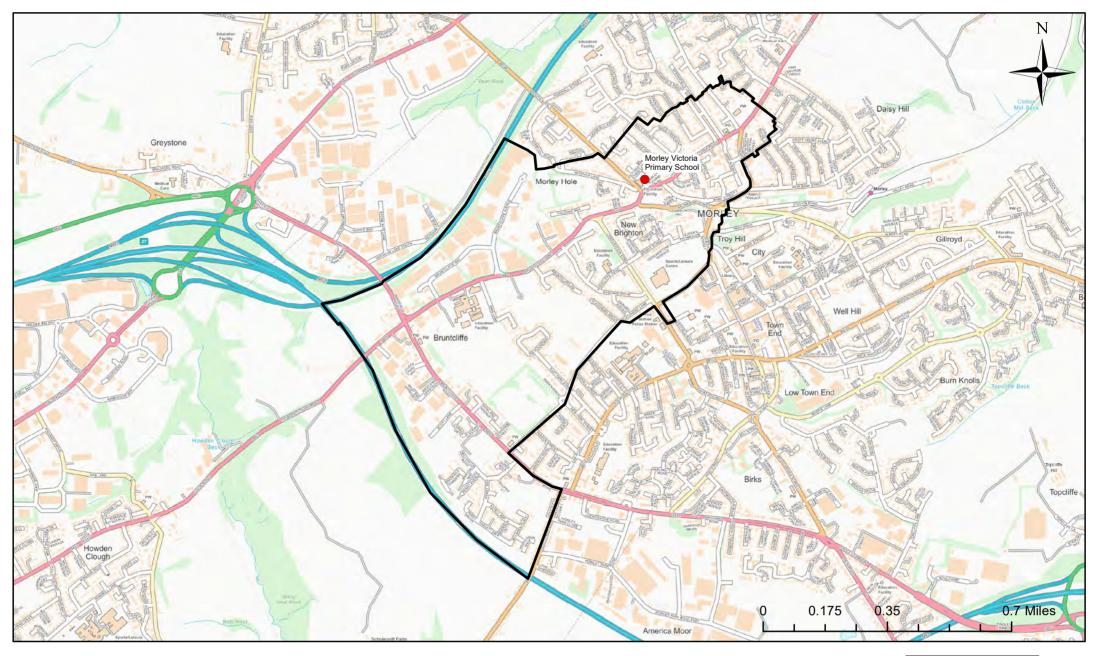


© Crown Copyright. Leeds City Council - 100019567 (2022)
This map produced by the Children's Performance Service, Children's Services, Leeds City Council.

Applicants living in the catchment priority area are not guaranteed a place, but their application would meet the catchment priority of the school's admission policy.



# **Morley Victoria Primary School Catchment Area**



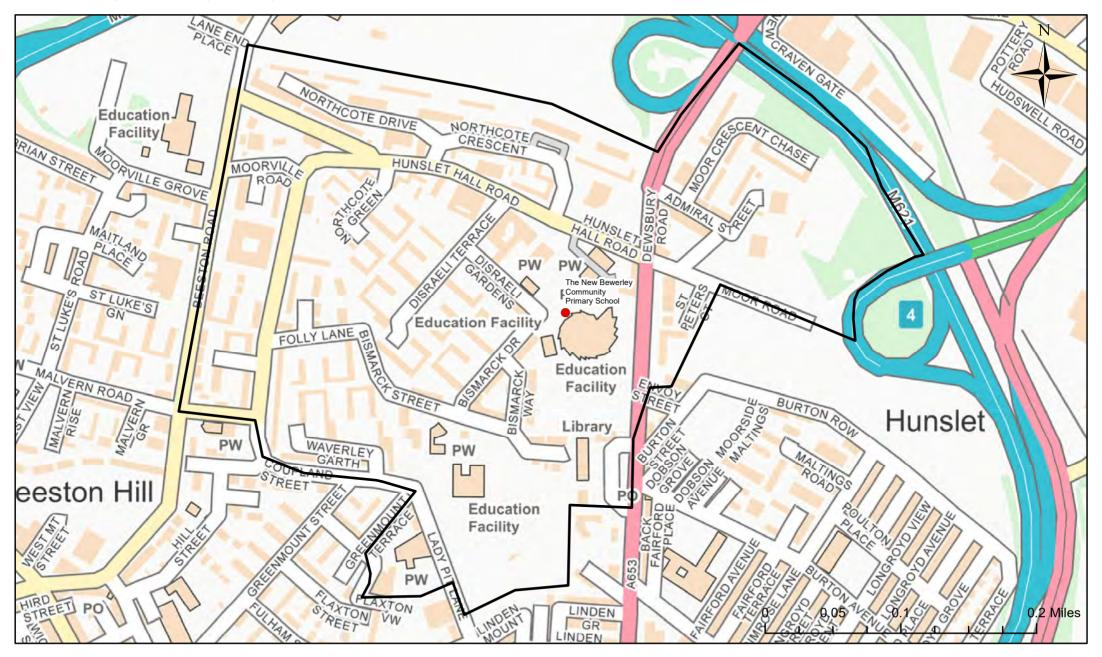


© Crown Copyright. Leeds City Council - 100019567 (2022)
This map produced by the Children's Performance Service, Children's Services, Leeds City Council.

Applicants living in the catchment priority area are not guaranteed a place, but their application would meet the catchment priority of the school's admission policy.



#### **New Bewerley Community Primary School Catchment Area**



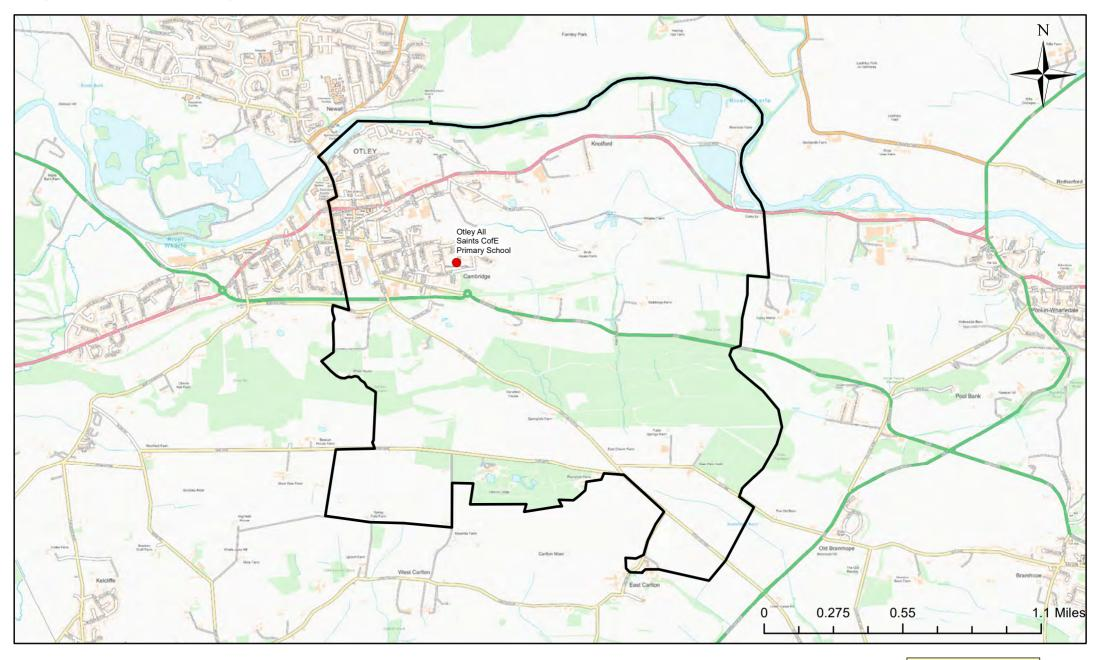


© Crown Copyright. Leeds City Council - 100019567 (2022)
This map produced by the Children's Performance Service, Children's Services, Leeds City Council.

Applicants living in the catchment priority area are not guaranteed a place, but their application would meet the catchment priority of the school's admission policy.



# Otley All Saints CofE Primary School Catchment Area



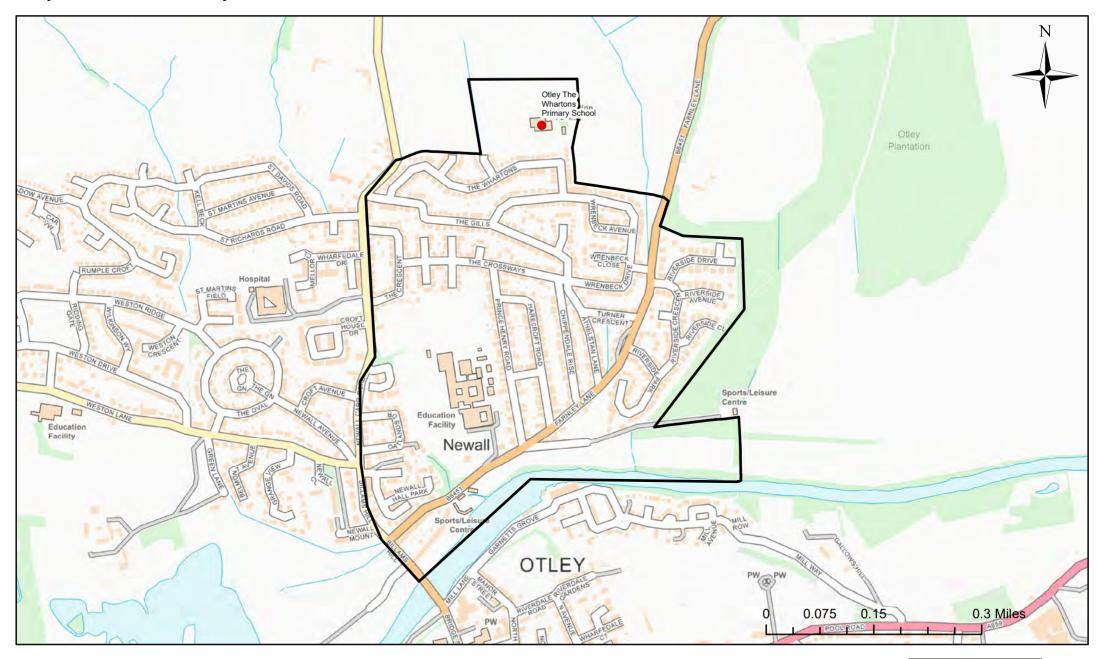


© Crown Copyright. Leeds City Council - 100019567 (2022)
This map produced by the Children's Performance Service, Children's Services, Leeds City Council.

Applicants living in the catchment priority area are not guaranteed a place, but their application would meet the catchment priority of the school's admission policy.



# **Otley The Whartons Primary School Catchment Area**



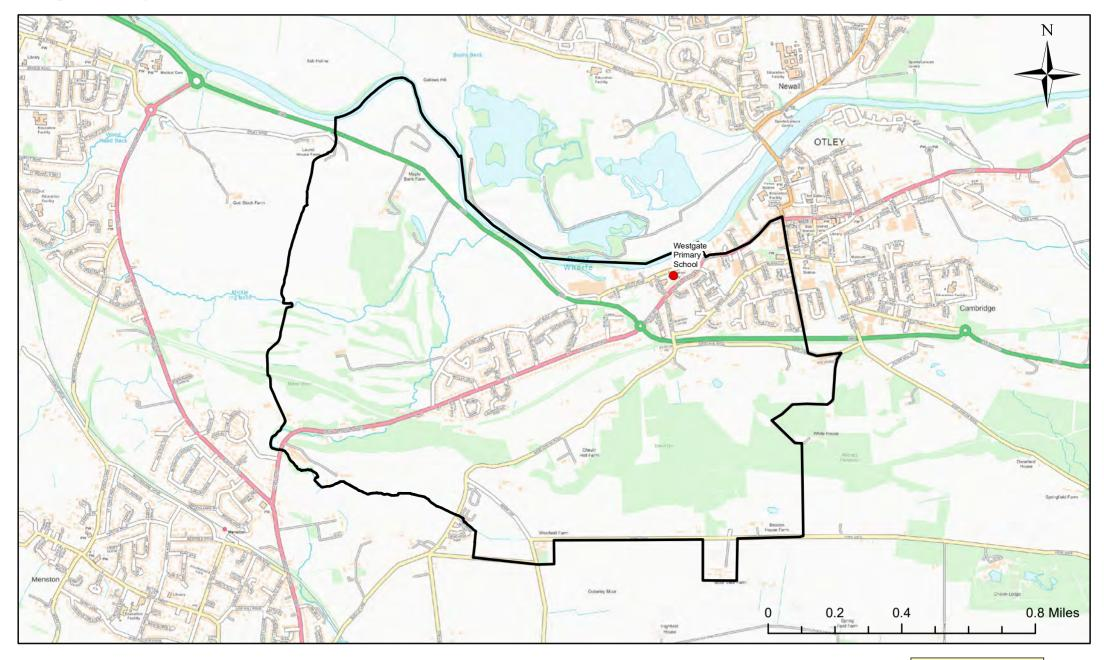


© Crown Copyright. Leeds City Council - 100019567 (2022)
This map produced by the Children's Performance Service, Children's Services, Leeds City Council.

Applicants living in the catchment priority area are not guaranteed a place, but their application would meet the catchment priority of the school's admission policy.



# **Westgate Primary School Catchment Area**





© Crown Copyright. Leeds City Council - 100019567 (2022)
This map produced by the Children's Performance Service, Children's Services, Leeds City Council.

Applicants living in the catchment priority area are not guaranteed a place, but their application would meet the catchment priority of the school's admission policy.

