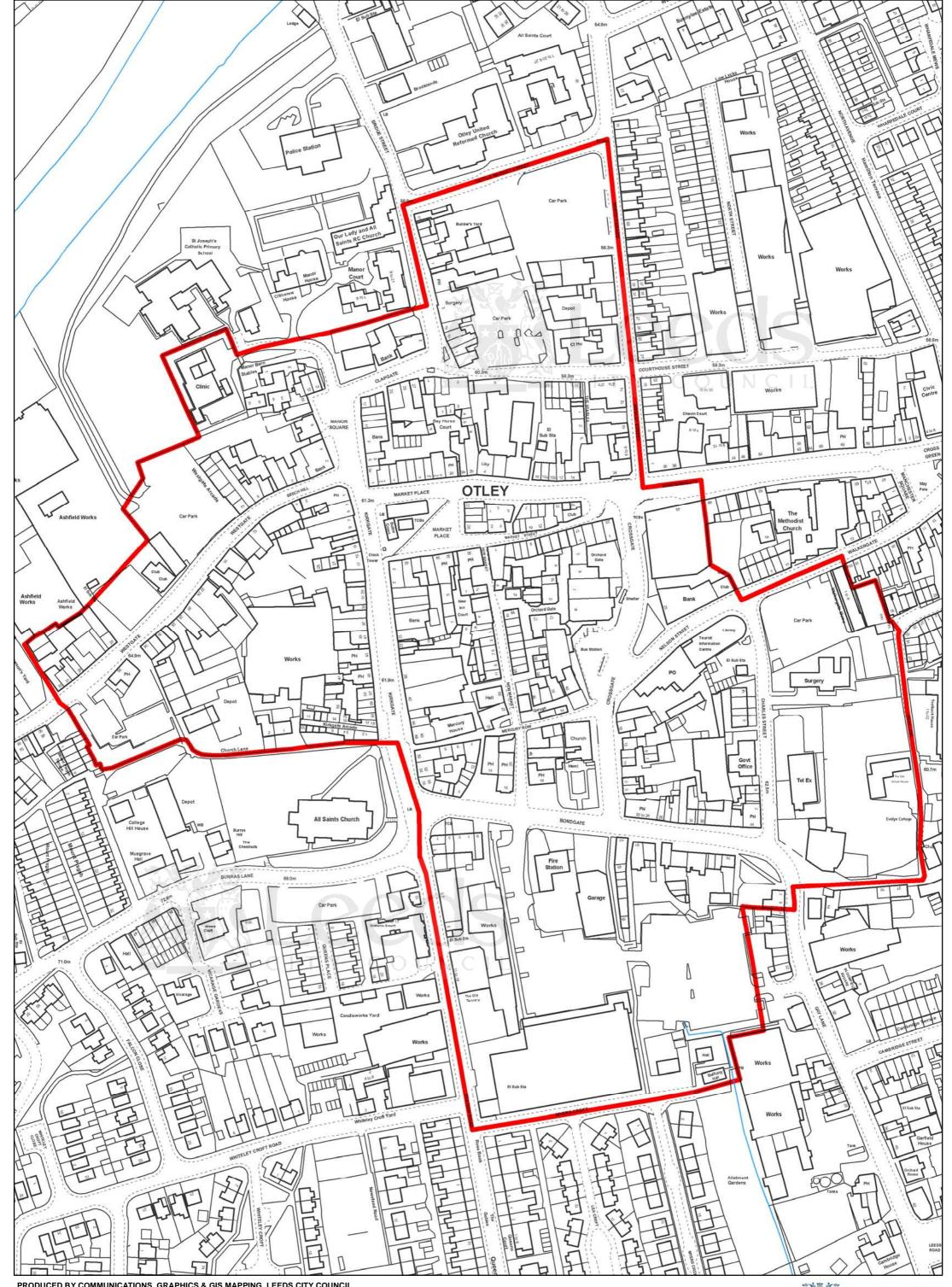


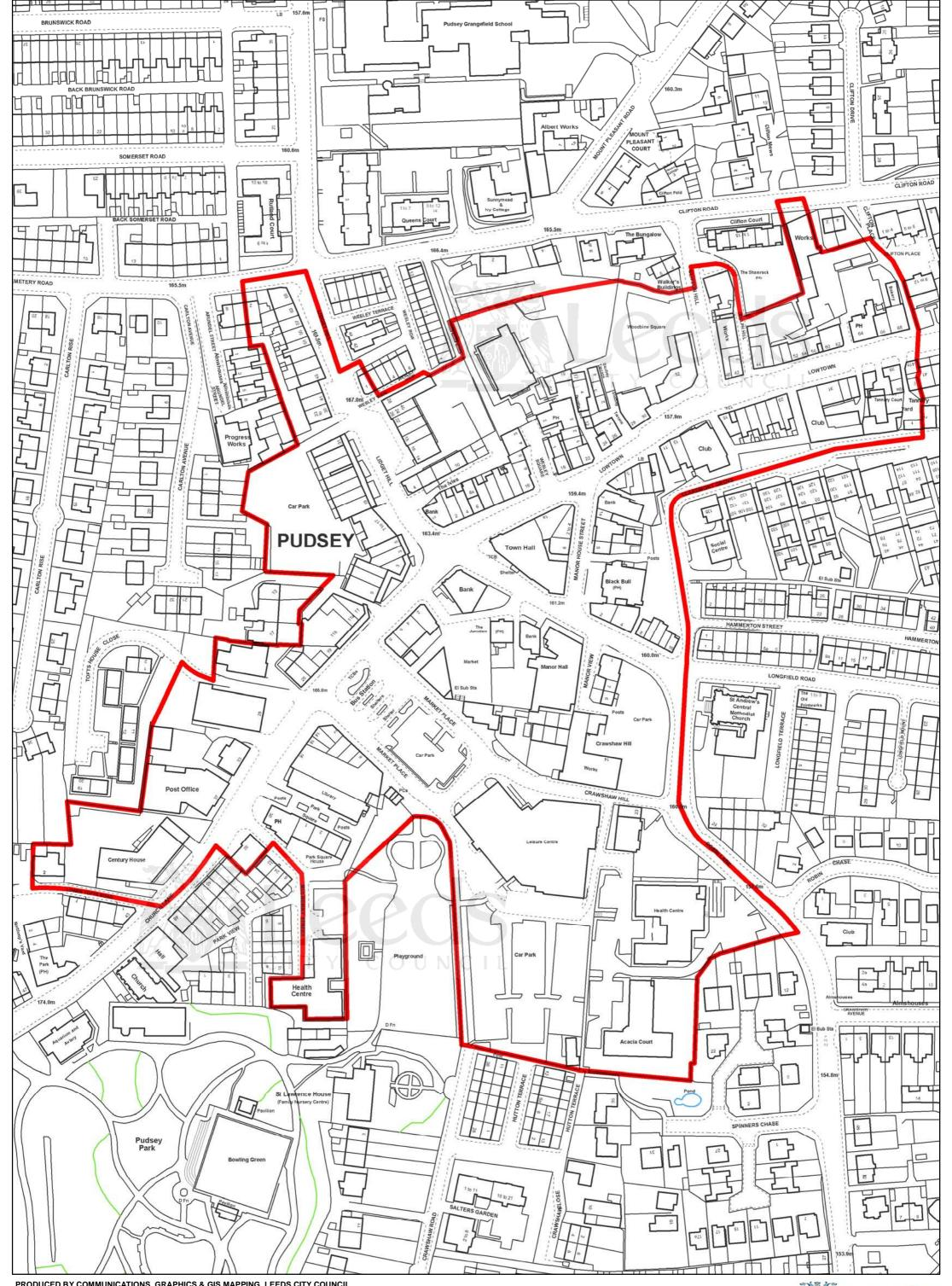
(31) Oakwood



This map is based upon the Ordnance Survey's Digital data with the permission of the Ordnance Survey on behalf of the Controller of her Majesty's Stationery Office. (c) Unauthorised reproduction infringes Crown Copyright and may led to prosecution or civil proceedings. (c) Crown Copyright. All rights reserved. Leeds City Council O.S. Licence No. - 100019567 (2009)

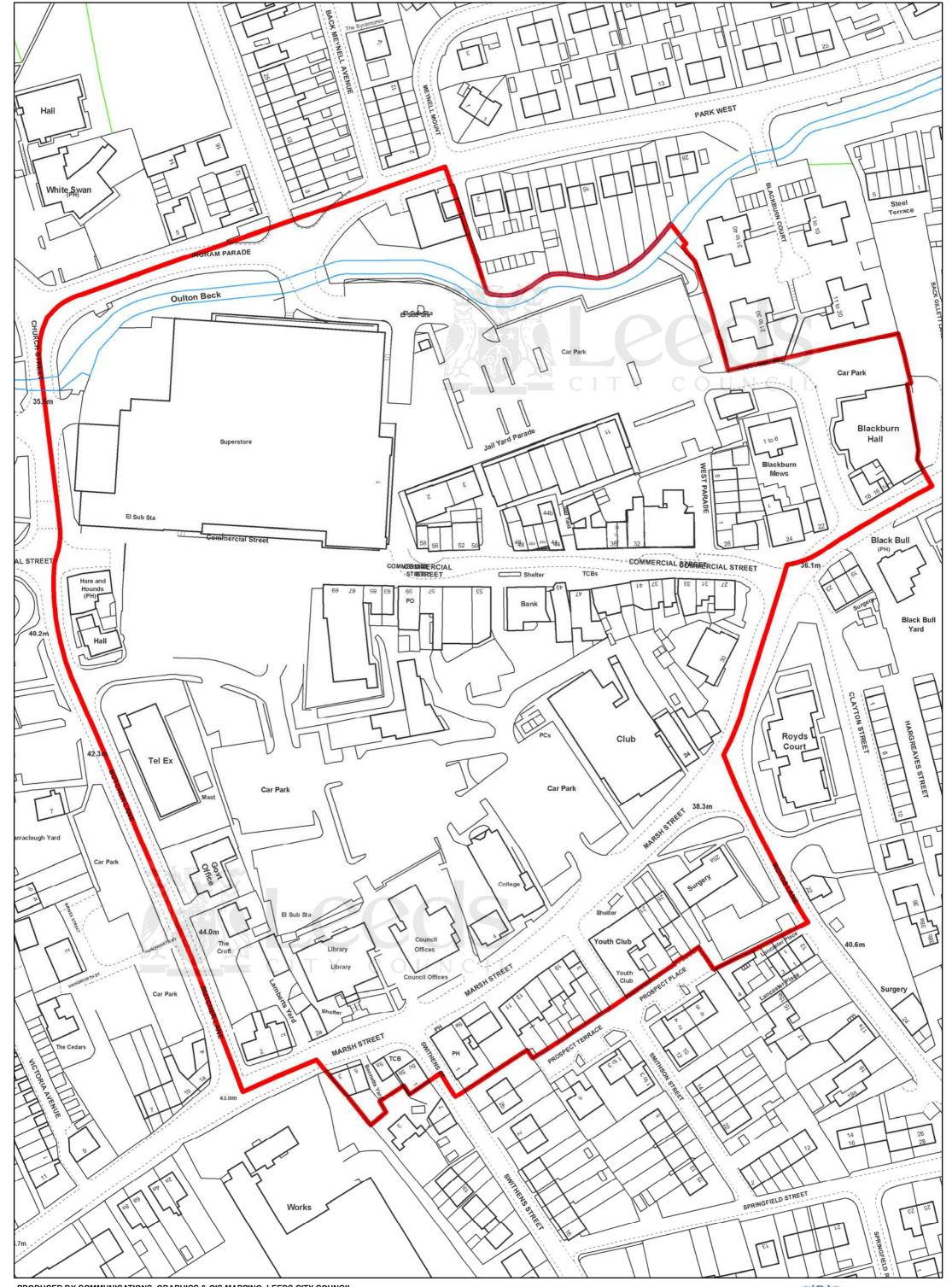
(32) Otley





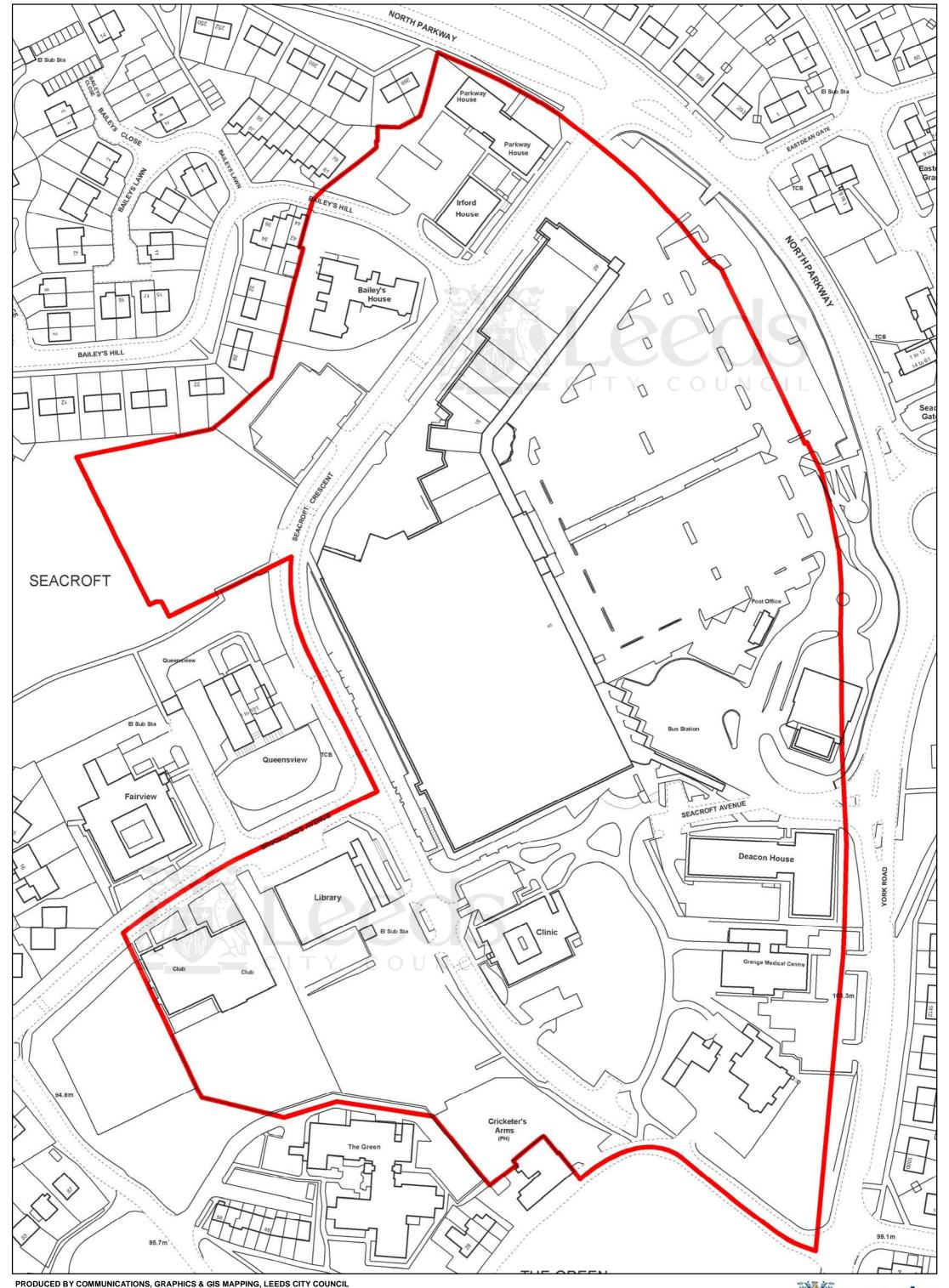
This map is based upon the Ordnance Survey's Digital data with the permission of the Ordnance Survey on behalf of the Controller of her Majesty's Stationery Office. (c) Unauthorised reproduction infringes Crown Copyright and may led to prosecution or civil proceedings. (c) Crown Copyright. All rights reserved. Leeds City Council O.S. Licence No. - 100019567 (2009)

Leeds



This map is based upon the Ordnance Survey's Digital data with the permission of the Ordnance Survey on behalf of the Controller of her Majesty's Stationery Office. (c) Unauthorised reproduction infringes Crown Copyright and may led to prosecution or civil proceedings. (c) Crown Copyright. All rights reserved. Leeds City Council O.S. Licence No. - 100019567 (2009)





This map is based upon the Ordnance Survey's Digital data with the permission of the Ordnance Survey on behalf of the Controller of her Majesty's Stationery Office. (c) Unauthorised reproduction infringes Crown Copyright and may led to prosecution or civil proceedings. (c) Crown Copyright. All rights reserved. Leeds City Council O.S. Licence No. - 100019567 (2009)



